

SiteMetrix Survey

FUTURA

Precision & Reliability at an **Affordable Price**



UNPRECEDENTED

VALUE FOR SURVEY PROFESSIONALS

SiteMetrix® Survey

SiteMetrix® Survey is a complete GNSS RTK surveying and mapping software solution design based upon years of accumulated market experience. SiteMetrix® combines surveying and mapping data acquisition functions when paired with a Futtura's F631 RTK Survey Smart Antenna. Users can seamlessly perform data collection, and layout all in one easy-to-use application. The software's outstanding graphic display and powerful functions can integrate as an essential tool for your enterprise.

Low Cost - Loads of Features

- Multiple configurations available
 - Single or dual packages
- Over 800 channels to receive all satellite signals
 - Any receiver can be base or rover
- Integrated dual band radios
 - UHF or 915 spread spectrum
- RTK network compatible
- Full day battery operation up to 12 hours
 - Hot swappable batteries
- Tilt correction up to 30° from vertical
- Reliable Backed by a 3 year warranty





F631 Ruggedized Base/ Rover

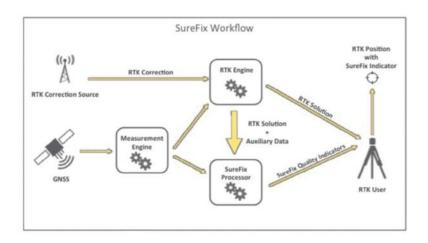
- Multi-frequency, Multi-GNSS GPS/GLONASS/ BeiDou/Galileo/QZSS capable (all standard)
- Integrated 400/900 MHz radio
- Powerful WebUI with serial, Bluetooth and Wi-Fi connections
- Integrated global cellular modem
- Integrated IMU for tilted pole measurements
- AthenaTM RTK engine provides best in class
- Supports long-range 50Km RTK baselines



SiteMetrix[®]Survey Key Features

- Simple to learn and use graphical user interface
- Real-time Google Streets or satellite view
- Data Exchange in SHP/DXF/ DWG/XML and more
- Full CAD support features and staking
- Easy volume calculation and ability to generate points from polylines
- Fast and customizable stake out functions
- Stake surfaces and offsets to compare plan vs as-built
- Optional voice options for both topo and layout/staking
- Comprehensive COGO routines
- Designed to support your everyday workflows





SUREFIX® RTK

SUREFIX® RTK - Is a ground-breaking solution offering a real time, dual solution point verification.

With SUREFIX® RTK, crews can be assured the shot they take is a true solution every time..

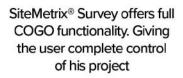


FT32 Android Tablet

- Fully ruggedized tablet for field applications
- Sunlight Viewable display
- Android operating system
- · Bluetooth, Wi-Fi, and cellular modem
- FT32 8" display
- · IP67 rated
- Qualcomm® Processor

Performance - Simplicity - Value








SiteMetrix® Survey offers multiple map views.

Ant. H:6.13ft+0.23ft

Elev:546.557




With cell service you can view your job on google maps.



In-depth stake out capability

Your Local Dealer





For more information on Futtura 3D solutions

COPYRIGHT © 2022 INTEQ DISTRIBUTORS. ALL RIGHTS RESERVED.

624 Krona Dr., Suite 110 Plano, TX 75074 Telephone: 1-405-789-9900 Toll Free: 1-877-399-9900 Fax: 1-405-470-1772

www.futturaus.com